Tools for the Rural Pact: the Rural Observatory and the European Startup Village Forum

Simone Sasso
Economist/Policy Analyst
European Commission, DG Joint Research Centre

Uppsala, 4 May 2023



Outline

This presentation will:

- Give an overview on the scope and functions of the Rural Observatory
- Introduce the European Startup Village Forum and define the Startup Village concept
- Look ahead to next activities and steps for science and policy in EU rural areas



The Rural Observatory



EU Rural Action Plan: Transversal actions



RURAL PROOFING will be introduced to review major EU policies and consider potential impacts and implications on rural areas.



A RURAL OBSERVATORY will be set up in the Commission to deepen data collection and analysis on rural areas to support policymaking.



a core component of the LTVRA and a transversal action in support of policymaking and rural proofing



EU RURAL ACTION PLAN

The Rural Action Plan will bring different EU policy areas together to turn the Vision into a reality by...



CREATING AN INNOVATION ECOSYSTEM

Rural revitalisation platform Research and innovation for



Sustainable multimodal mobility best practices for rural areas. Promoting digital future for rural areas.



INCREASING ENVIRONMENTAL, CLIMATI

AND SOCIAL RESILIENCE

Support rural municipalities in energy transition and fighting climate change.

Climate action in peatland through carbon farming.

Proposed EU Mission on soil health and food.

Social resilience and women in rural areas.



SUPPORTING ECONOMIC DIVERSIFICATION

Entrepreneurship and social economy in rural areas.







RURAL PROOFING will be introduced to review major EU policies and consider potential impacts and implications on rural areas.



A RURAL OBSERVATORY will be set up in the Commission to deepen data collection and analysis on rural areas to support policymaking.



"Our rural areas are the fabric of our society and the heartbeat of our economy"

President von der Leyen - July 2019 (Policy guidelines for 2019-2024)

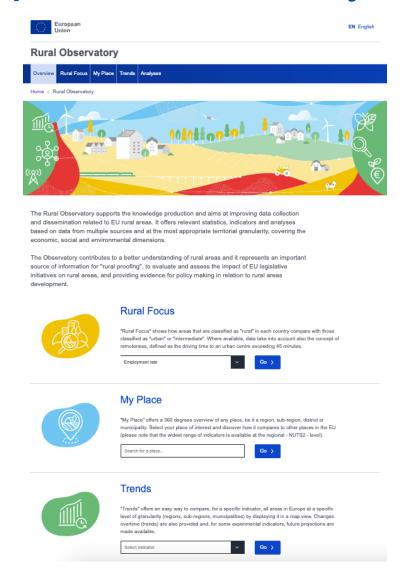
Scope of the Rural Observatory



- Collection of existing indicators and production of new indicators targeted to the analysis of rural areas
- Elaboration of analytical papers with focus on prominent rural topics
- Integration of contributions from external stakeholders and experts
- Setup of a "Rural Data Platform" to disseminate data and knowledge on rural areas, which provides:
 - comparability
 - full EU coverage



https://observatory.rural-vision.europa.eu



Available in **24 languages** (machine translation)

Main entry points:

- Rural Focus
- My Place
- Trends
- Thematic analyses

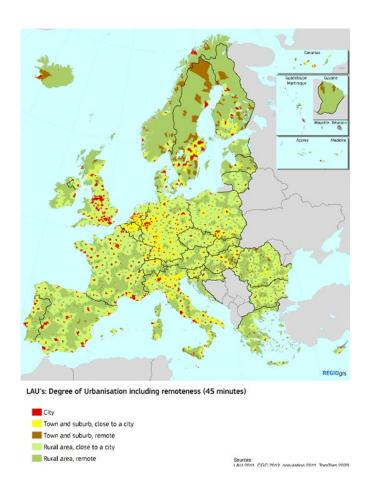
Interactive Tools



Which tool for which stakeholder?



Where are the Rural Areas?

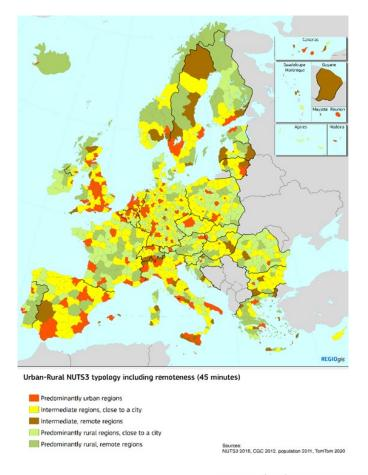


← DEGURBA

More detailed, requires source data at the grid or municipality level

URT →

Less detailed, requires source data at sub-regional (NUTS3) level

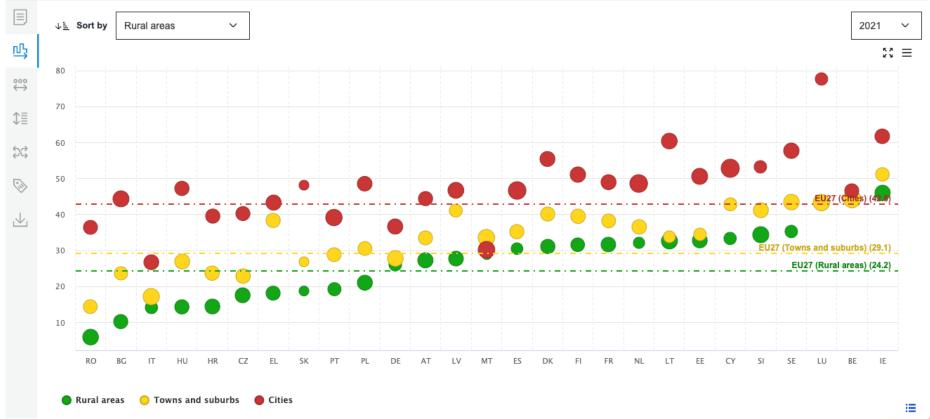




DEGURBA: example

Tertiary educational attainment (25-64) (%)

Search and compare...





Focus on individual region or municipality



Cities

Rural areas

Towns and suburbs

My Place

"My Place" offers a 360 degrees overview of any place, be it a region, sub-region, district or municipality. Select your place of interest and discover how it compares to other places in the EU (please note that the widest range of indicators is available at the regional - NUTS2 - level).

Search for a place... Go >

NUTS2 (Andalusia)

NUTS3 (Sevilla Province)

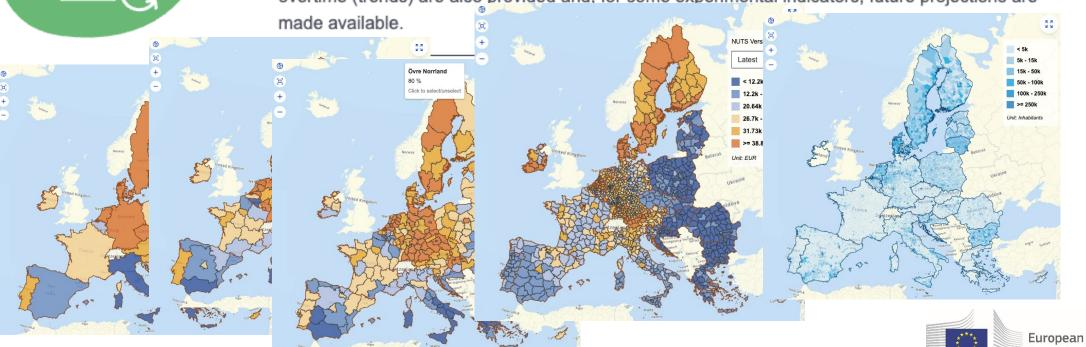
LAU (Sevilla)

European

Focus on a specific indicator

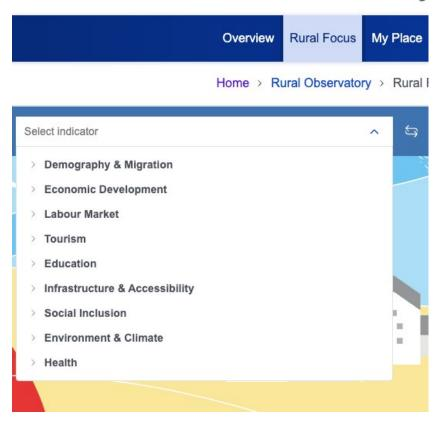
Trends

"Trends" offers an easy way to compare, for a specific indicator, all areas in Europe at a specific level of granularity (regions, sub-regions, municipalities) by displaying it in a map view. Changes overtime (trends) are also provided and, for some experimental indicators, future projections are



Main thematic areas

Rural Observatory





- The availability of indicators depends on the level of granularity (NUTS2, NUTS3, LAU)
- In some cases, indicators are available at the regional / municipal level but not by degree of urbanisation, or vice-versa
- One of the main challenges consists in ensuring comparability over time, due to NUTS and LAU boundaries changes

European

Thematic Analyses

I just can't make sense of this data.



Have you tried looking at the pictures?



To be usable, data must be:

- accessible
- understandable
- → visualisations, infographics, sound research



The European Startup Village Forum



Startup Village Forum and the Rural Action Plan



- The LTVRA's flagship action on Research and Innovation for rural communities acknowledges the enabling role of innovation ecosystems as a driver empowering these areas and their citizens.
- The Startup Village Forum (SVF) is part of this flagship action.



Startup Village Forum and the NEIA



- The New European Innovation Agenda aims to position Europe at the forefront of the new wave of deep tech innovation and start-ups. The agenda brings together policies, investments and instruments in a coherent approach to drive systemic change and impact.
- The NEIA's support to Startup Villages is aimed at addressing the innovation divide and harnessing opportunities offered by EU rural areas.



Startup Village Forum




The **SVF** is intended

- to be an open and inclusive space for rural stakeholders for sharing and learning from each other
- to better understand the dynamics that operate in rural areas in terms of entrepreneurship and innovation
- to strengthen territorial ecosystems and contribute to accelerate the spread and adoption of innovation in rural areas



What is a Startup Village?



A place (or a network of small places) that embraces innovation and ambitious entrepreneurship as a way to unlock development potential and support wellbeing in rural areas.

By combining local place, people, and purpose with external knowledge, resources, and markets, a Startup Village strives to provide favourable conditions for entrepreneurial and innovative ecosystems to flourish.



CONCEPTUAL BUILDING BLOCKS

INNOVATION SPACE VILLAG Startups aim to **innovate** in product, Rural space mediates S **ECOSYSTEMS** ш Ш Ecosystems describe D S interdependent actors and contexts, **SCALES ENTREPRENEURSHIP** and bridge the other Ш building blocks. Z ART <u>S</u> Place-based action in Startups are **young** businesses growth ambitions. scales.



JRC Research Activity on Rural Innovation Ecosystems

- Startup Village Mapping Tool to develop a better understanding on the fuctioning of Startup Villages and their degree of readiness
- Analysis of good practices and initiatives to support entrepreneurship and innovation in European rural areas
- Exploratory study on the geographical distribution of startups in European rural areas and the relationship between **regional specialisation and startup emergence**.
- Development of a limited number of indicators to measure rural innovation and entrepreneurship, talking into account their specific features
- Analytical deep-dives on the enabling conditions to develop innovation ecosystems and innovative entrepreneurship in rural areas



Startup Village Mapping Tool

Understanding how innovation functions in rural areas is central for effective public and private sector's initiatives aimed at strengthening these territories. In February 2023, a rolling call for expression of interest was launched for all those European villages that intend to be Startup Villages. The map below will show the villages that have identified themselves as Startup Villages, and the information they provided. As the call remains open, the map will continue evolving.

If you represent a local authority and you think your village could qualify as a Startup Village, fill in the questionnaire!

Norway

Go to survey ☐



The map will show the existing results.

Startup Village Mapping Tool

Available on

https://startup-forum.rural-vision.europa.eu



Sweden





European

Research and innova

and growth in rural to

The European Starti promote startup-dr

This initiative is part includes a specific f

What is a star

EU VILLAGE









About this village

Country:

in the European Union

Size:

less than 15 000 inhabitants

Distance from the nearest main city:

less than 20 minutes' drive

Institution providing information for this factsheet:

EU Village's Municipality



Why can EU Village be considered a Startup Village?

Our town has invested in developing mentoring schemes for startups, as well as functional co-working and networking spaces and regular events with established universities. These elements, in addition to available high-speed connection, have attracted a number founders and digital nomads.



Factors facilitating local innovation and entrepreneurship









Research and innov and growth in rural to

The European Start promote startup-di

This initiative is part includes a specific f

What is a sta

What are the

Startup Village

Understanding how sector's initiatives a expression of interes Villages. The map be the information they

If you represent a loc the questionnaire!

EU Village's Municipality

GISCO, @ EuroGeographics for the administrative boundaries. | Disclaimer

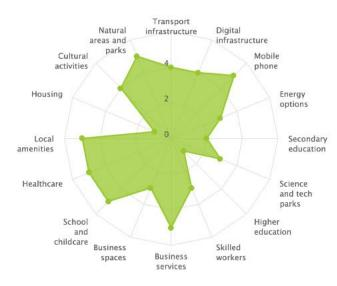


Why can EU Village be considered a Startup Village?

Our town has invested in developing mentoring schemes for startups, as well as functional co-working and networking spaces and regular events with established universities. These elements, in addition to available high-speed connection, have attracted a number founders and digital nomads.



Factors facilitating local innovation and entrepreneurship



Co-working facilities

Fablab facilities

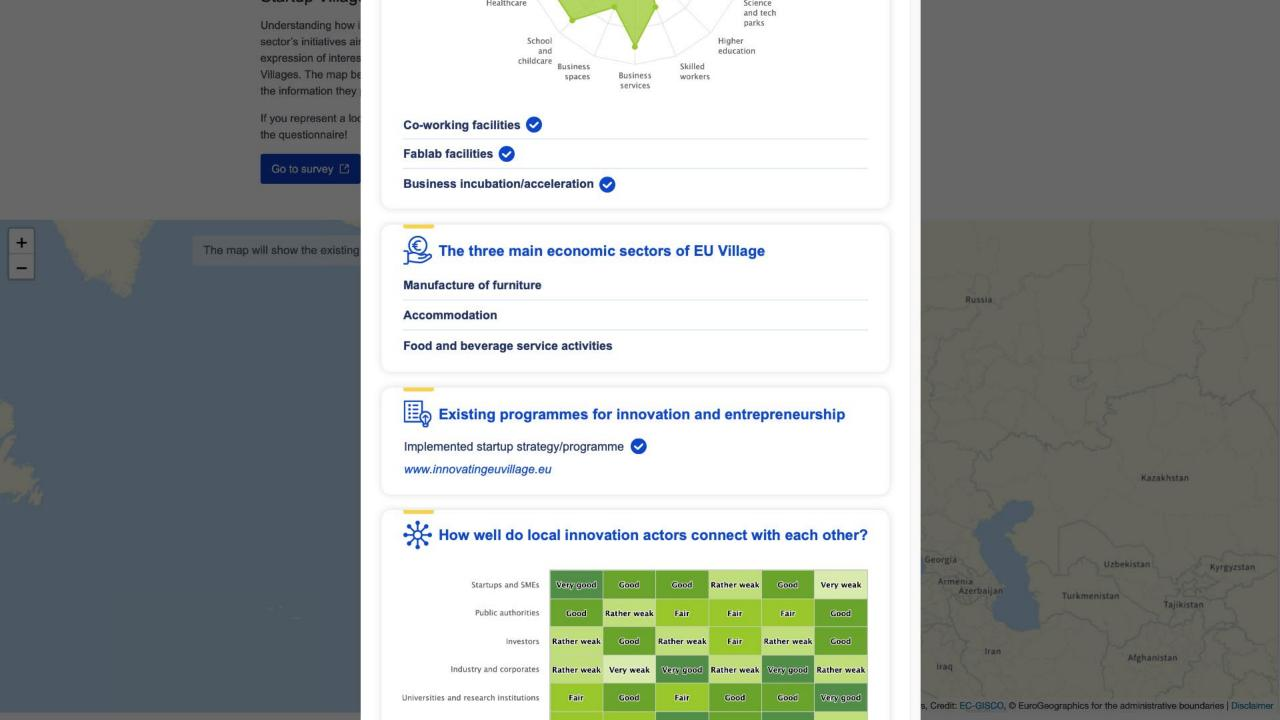
Business incubation/acceleration





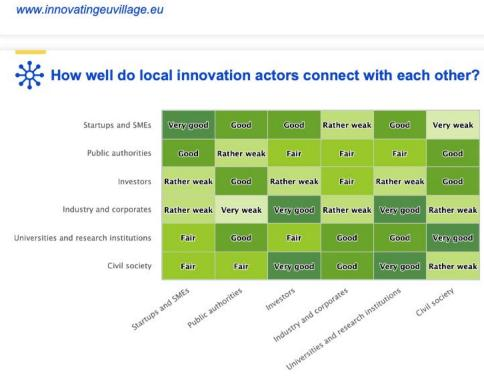
The three main economic sectors of EU Village







Publications



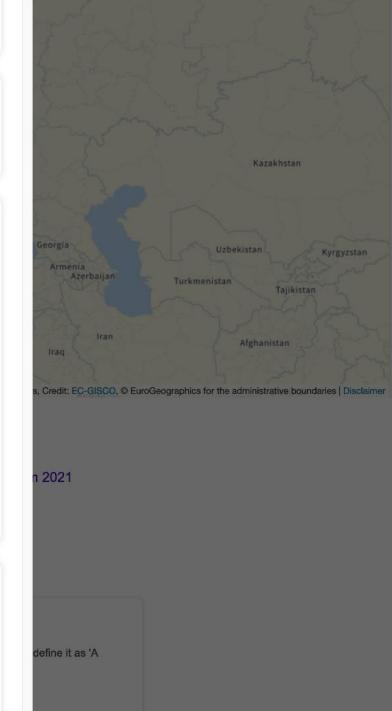
Existing programmes for innovation and entrepreneurship

Accommodation

Food and beverage service activities

Implemented startup strategy/programme





Rural Toolkit

What is it?

An online guide for rural actors (local authorities and stakeholders) to identify the **EU funding opportunities** (in 2021-2027) that better match their needs to revitalize and develop rural areas

It also provides **inspirational examples** on how those funding initiatives has been used and combined

Work plan

Survey to all EU Services and Agencies to identify the key funds, programmes, instruments and support mechanisms for the period 2021-2027 — Done

A workshop with rural stakeholders to test the functionality and user friendliness — July

Launch of the 1st version of the Rural Toolkit during the Spanish Presidency — September

Release of a **2**nd **version** with more functionalities — December



Thank you

simone.sasso@ec.europa.eu



© European Union 2023

The information and views expressed in this presentation do not necessarily reflect an official position of the European Commission. For any use or reproduction of elements that are not owned by the EU, permission may need to be sought directly from the respective right holders.



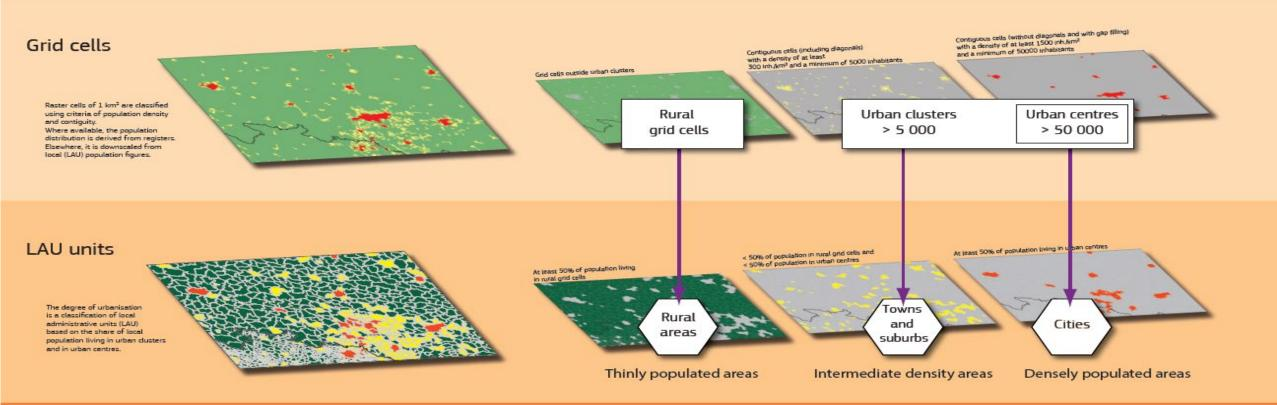
Annex





Degree of urbanisation

A classification of local administrative units



Regional and Urban Policy

This typology has been developed by DG Regional and Urban Policy in co-operation with DG Agriculture and Rural Development, Eurostat, DG Joint Research Centre and OECD.

Data sources: Eurostat, DG JRC, national statistical institutes

For more information:

egree of urbanisation classification:

to//ecourgoa.eu/eurostatistatistics-explained/index.php?title=Degree. of urbanisation classification - 2011 revis

Correspondence table of LAU:

ttp://ec.europa.eu/eurostat/ramon/miscellaneous/index.cfm/?TargetUrl=DSP_DEGURE

Three misconceptions







